FRANKSTON CITY GUIDE

YOUR GUIDE TO ARTS + CULTURE FOOD + DRINK, SHOPPING + ATTRACTIONS, TOURS + TRAILS

Interactive maps available online at discoverfrankston.com

FRANKSTON Enjoy EVERY MOMENT





ESCAPE THE EVERYDAY

Take a detour from the everyday to Frankston City and discover its unique blend of contemporary urban experiences, stunning coastal scenery and open spaces, all wrapped up with unpretentious pride and quirky hospitality.

Just 45 minutes drive south of Melbourne, you'll find a world of vibrant street art and larger than life sculptures; a thriving events, music and culture scene; fascinating heritage and homesteads; diverse culinary treats; and award winning breweries and distilleries to experience.

Coupled with a range of shopping meccas and friendly local markets, beautifully manicured gardens and playgrounds, pristine beaches with stunning bay views, and a variety of trails to enjoy, no day is the same.

Whether you're looking for the perfect day trip destination, to meet some locals, or create your own adventure, the endless opportunities in Frankston City.

Browse this guide for great ideas, including suggested self-guided driving, walking or cycling tours. For more information or to access the online interactive map go to **discoverfrankston.com.**

Please note: Public art may be subject to relocation or replacement

- * These properties are privately owned and not open to the public. Please respect the resident's privacy and do not enter the grounds.
- ^ These properties have limited access, please check the website for opening hours and days.
- Brigitte Dawson and Melissa Turner, referred to in this document, are the artists of Melbourne's Murals.

Frankston City Council acknowledges the traditional owners of the land in and around Frankston, the Boon Wurrung and Bunurong people.

Murals and Street Art	3
Sculptures	7
Cultural Heritage	9
Nature Reserves and Gardens	11
Landmarks and Points of Interest	13
Playgrounds and Picnics	15
Attractions and Recreation	17
Events and Shows	19
Shopping and Markets	21
Food and Drinks	23
Suggested trails	

City Walkabout25Coastal Arts Trail27Coastal Drive29

Accessibility

These icons have been provided as a guide only.





Book Street Art Walking Tours at discoverfrankston.com 100 FEB







60 Playne Street, Frankston (near Frankston Library) Artists: Melbourne's Murals



4



Untitled 60 Playne Street, Frankston (Frankston Library eastern wall) Artist: Peeta EAD



3 For further information go to discoverfrankston.com



Untitled Park Lane, Frankston Artist: Smug



Submerged Thompson Lane (off Wells Street), Artist: Clap Meataxe Design











Not All is Lost

Wells Lane, Frankston

Artist: Andrew Frazer





HIGH S

Castle on the Hill

Frankston

Frankston

Artists: Adrian Doyle

Thompson Lane (off Wells Street),







Students Against

Wells Lane (off Keys Street),

Artists: Local primary and

secondary school students

Trigger Bros Wall, Ross Smith

Artists: Phat 1 and Lady Diva

The Graceful

Avenue, Frankston

Graffiti

Frankston

Ascent

Artist: SatOne



Lake

War







Frankston 6 Dandenong Road West, Frankston Artist: Local Youth in conjunction with Frankston City Council



Aghi Ross Smith Lane, Frankston Artist: Vesod











Beast Mode Gallery Lane.

Artist: Clap Meataxe Design

Purple Platypus

From the Start to

the Beginning

in Pollution

Gallery Lane,

Gallery Lane,

Artist: Silence

Emerge

Gallery Lane,

Frankston

Frankston

Artist: Makatron

Frankston





27

28 🗖



Untitled

Frankston

60 Playne Street,

Artists: Peeta EAD









Artist: Helena



Artist: Sam Songailo





38 Stiebel Place. Frankston Artist: ORDER 55



12 Shannon Street Mall, corner of Stiebel Place. Frankston Artists: Melbourne's Murals



32



Untitled

Frankston

38 Stiebel Place.

Artist: PichiAvo

Artist: Loretta Lizzio



6





Reflective Lullaby Corner of Hastings Road and

Moorooduc Highway, Frankston (adjacent to Monash University) Artist: Gregor Kregar



Dreaming Poles

Pier Promenade, Frankston Foreshore Artists: Aunty Di and Uncle Beamo





Power of the Community Beauty Park, Corner Young and High Streets, Frankston Artist: Deborah Halpern

Sentinel Corner of The Esplanade and Nolan Street, Frankston Artist: Bruce Armstrong



Pier Promenade, Frankston Artist: Louise Lavarack

Sight Lines II

Frankston Pier.



Oasis Pier Promenade Frankston Foreshore Artist: Anna Minardo



7 For more information, further listings and to access the online interactive maps, please go to discoverfrankston.com

8



Kangaroo Apple Corner Long Island Drive and Wells Street, Frankston Artists: Maree Clarke and Vicki Couzens



1A Palm Court, Frankston Artist: David Murphy





Seaford Community Centre, 1/6 Broughton Street, Seaford Artist: Keld Moseholm





Tree of Life McClelland Sculpture Park+Gallery Artist: Phil Price







390 McClelland Drive, Langwarrin

See more sculptures along Peninsula Link (peninsulalink.com.au/page/features/public_art) and EastLink (eastlinkhotel.com.au/news/eastlink-art).



Artist: Mike Van Dam

Hermitage

Artist: Jacki Staude

Corner Station Street and

Nepean Highway, Seaford

10N Nepean Highway, Seaford











Tower Central median strip Intersection of Plavne Street and Nepean Highway, Frankston

Grimwade Clock





Cruden Farm[^]

Langwarrin

Ġ

60 Cranbourne-Frankston Road,





Langwarrin Flora and Fauna Reserve Access and parking is available via McClelland Drive, Langwarrin



Mulberry Hill

National Trust^ 385 Golf Links Road, Langwarrin South





Gulls Way







Memorial Beauty Park 51N High Street, Frankston





Frankston War





Mechanics

Institute[^]

and Sight Line Frankston Pier, Pier Promenade, Frankston Sight Line Artist: Louise Lavarack

Kananook Creek and Boulevard

Between Pier Promenade, Frankston and Eel Race Road, Seaford











Enjoy NATURE RESERVES AND GARDENS



Creek Reserve Caladenia Circuit, Frankston South



Lower Sweetwater Creek Reserve Fenton Crescent, Frankston South

Upper Sweetwater





Beauty Park 51N High Street, Frankston

George Pentland Botanic Gardens^ Between Yuille, William and Foote Streets, Frankston



Frankston Waterfront Pier Promenade, Frankston Ġ.



Between Pier Promenade, Frankston and Eel Race Road, Seaford

Seaford Foreshore 10N Nepean Highway, Seaford











Langwarrin



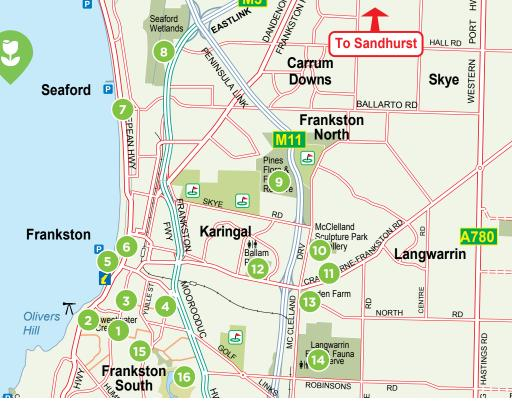




Paratea Flora and Fauna Reserve Rosedale Grove Frankston South



Frankston Nature Conservation **Reserve**[^] Jeremy Way, Frankston South





The Pines Flora and Fauna Reserve 139N Excelsior Drive, Frankston North

McClelland

Murdoch

Arboretum[^]

38R Edward Street,

Ġ.

Sculpture Park



Cruden Farm^ 60 Frankston-Cranbourne Road, Langwarrin



Langwarrin Flora and Fauna Reserve McClelland Drive. Langwarrin

11 For more information, further listings and to access the online interactive maps, please go to discoverfrankston.com

Enjoy LANDMARKS **AND POINTS OF INTEREST**



Olivers Hill Lookout 600N Nepean Highway, Frankston



Olivers Hill Jetty Nepean Highway, Frankston South





Frankston Visitor Information

Frankston

Boardwalk

Pier Promenade,

Frankston

Centre[^] 7N Pier Promenade. Frankston

5



Seally for the forther than the forther than the forther the



Frankston Beach,











Wells Street Plaza Precinct Wells Street. Frankston

69A Young Street, Frankston

Eletcher Road.

Frankston

PARC'

Frankston

Ġ

Peninsula Aquatic

Recreation Centre

16N Cranbourne Road.



Frankston Library[^] 60 Playne Street, Frankston Ġ.

Frankston Arts

27-37 Davey Street, Frankston 6 5 6 oc

Monash University[^]

and theatres including George

Jenkins Theatre. Performing and

Moorooduc Highway, Frankston

Performing and visual arts venue. Exhibition gallery spaces

Centre and

Cube 37^







Seaford

visual arts venue.

13 For more information, further listings and to access the online interactive maps, please go to discoverfrankston.com







February Frankston Waterfront. Pier Promenade, Frankston

Blessing of

the Waters*

Frankston Waterfront.

Pier Promenade, Frankston

January





Ventana Fiesta

February-March Frankston Arts Centre and Precinct, 27 Davey Street, Frankston

Live and Local March Wells Street Central, Frankston

Frankston Foreshore-Pier Promenade Broughton Street Reserve, Seaford Youth Central, Frankston



The Big **Picture Fest** March Frankston City Centre

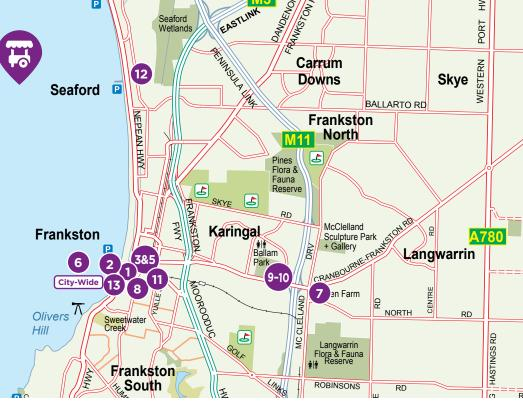


Graze Frankston City March-April



City-wide







Relay for Life * September Ballam Park 260R Frankston-Cranbourne Road, Frankston

Pets' Day Out

October

Ballam Park

Road, Frankston

Frankston's

of Lights

November

Frankston

Davey Street,

Christmas Festival





Frankston Arts Centre and Cube 37 27-37 Davey Street, Frankston




Leading the Chase* January-June City-wide

IMPORTANT: Due to the evolving COVID-19 situation and government restrictions regarding public gatherings, events may be cancelled, varied or postponed with limited notice. For the latest updates go to discoverfrankston.com

* Organised by third party















Montague Parks Playground 59-65 Kars St. Frankston

Playground

Foreshore Frankston



Frankston Regional Foreshore





Beauty Park Playground 51N High Street, Frankston



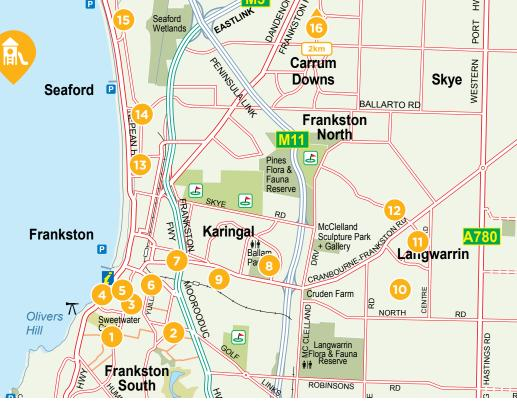






Witternberg Witternberg Road,







12

Jubilee Park Playground Hillcrest Road, Frankston

Playground

Southgateway

Richard Drive, Langwarrin

Reserve

Southgateway, Langwarrin

Playground

Lloyd Park

Playground

Langwarrin

Cranbourne-Frankston Road,







Seaford North Reserve Playground 50 Railway Parade, Seaford







Carrum Downs Recreational Reserve Wedge Rd, Carrum Downs

17 For more information, further listings and to access the online interactive maps, please go to discoverfrankston.com





Frankston Yacht Club 30 Long Island Drive, Frankston



Frankston Boat Hire Kananook Creek (End of Davey St). Frankston





Holey Moley Golf



Cinemas Village Cinemas Karingal 197 Karingal Drive, Frankston and HOYTS Frankston Bayside Entertainment Complex 21 Wells Street, Frankston



Strike Bayside Bayside Entertainment Centre 21 Wells Street, Frankston



Excape Frankston 3A Wells Street,



Frankston



6N Cranbourne, Road, Frankston





12

Pines Forest Aquatic Centre Forest Drive, Frankston North

Gravity Zone

Bayside Rock

Climbing

9 Network Drive.

Carrum Downs

Funtopia

586 Frankston-Dandenong

Road, Carrum Downs

25 Oliphant Way,

Seaford



Sk8house 3/2 Amayla Crescent, Carrum Downs



Centenary Park Golf Course McClelland Drive. Frankston



Sandhurst Golf Club

Clubhouse Lane Sandhurst



The Bramble Farm 25 Lyppards Road, Langwarrin



Enjoy SHOPPING AND MARKETS



City Centre

Frankston CBD







Frankston **Power Centre** 111 Frankston-Cranbourne Road, Frankston









Karingal Hub Shopping Centre 330 Cranbourne Road, Frankston

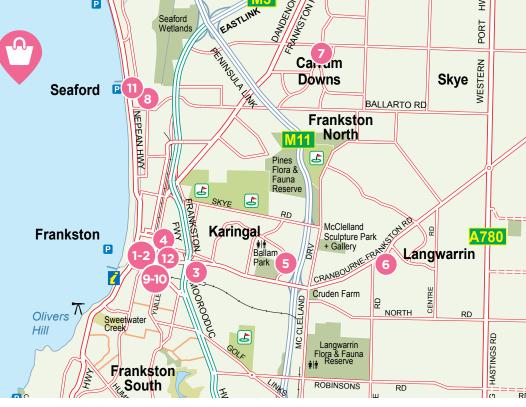


Carrum Downs Regional Shopping





Seaford Shopping











Operates on the third Sunday of each month. Broughton Street Reserve, Broughton Street, Seaford

Local Markets

Visit the Discover Frankston website to find more markets held in the Frankston region and surrounds. discoverfrankston.com



Frankston

Operates every Sunday







Dining out in Frankston City is diverse and fun.

Be tantalised by quality restaurants, cafes, bistros and hotels showcasing local produce and international flavours to suit every occasion.

From Frankston South to the CBD, Seaford and beyond, the City is alive delivering vibrant and colourful atmospheres, and culinary treats not to be missed.

Enjoy unique dining experiences nestled in quaint neighbourhood villages, iconic waterfront destinations and within funky industrial warehouses. Explore our lively city centre streets and laneways to discover dining along bustling footpaths, and within innovative parklets. In Frankston City, you will also find some of the best tap houses, distilleries and brew houses south of Melbourne offering tours, tastings, food and entertainment. Whatever you do, come to Frankston City with an appetite.

To find out more and for a detailed listing of all the places to eat and drink go to discoverfrankston.com.









Restaurants, Cafes and Takeaway

Whether its comfort food, a guick catch or a gourmet dining experience, there are plenty of dining in and take-away options available.

Bars, Clubs and Pubs

No matter the day or night, Frankston's pub scene entertains. Enjoy live music, dance to some golden oldies or the latest hits, and chow down on pub classics.

Waterfront Dining

Take a wander to the waterfront and enjoy a bite to eat while taking in the spectacular bay side views.

Family Friendly Dining

With kid's menus, installations and overall experience kept in mind, find your ideal family nosh-up that promises to please everyone.



Get your gang together and discover some of the best tap houses, breweries and distillers south of Melbourne.

Local Produce

Visit local bakeries, butchers,

retailers to find everything you need to create your own taste

delis, markets, fruit and vegetable



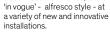
Dog Friendly Dining

sensation.

Wine and dine your four-legged friend at a "paw-fect" outdoor venue that welcomes your puppy pals too.







Outdoor Dining

Reconnect with friends, and dine



CITY WALKABOUT

Recommended 2+ hours walk



Frankston Waterfront and **Visitor Information** Centre[^] 7N Pier Promenade. Frankston





Plowman Place, Frankston







Untitled Park Lane, Frankston Artist: Smug



Wells Street Plaza Precinct Wells Street, Frankston







38 Stiebel Place, Frankston Artist: Pichiavo

PichiAvo



Mary Jayne Gallery Lane, Frankston (Station Street end of Gallery Lane) Artist: Lucy Bonnin



11



Wonderland and Nutcracker[®]

60 Playne Street, Frankston Artists: Melbourne's Murals





Old School House Museum[^] Within Frankston Primary School 40 Davey Street, Frankston

Dreaming Poles George Pentland Botanic Gardens, Corner Williams and Foot Streets, Frankston Artists: Aunty Di and Uncle Beamo





Power of Community

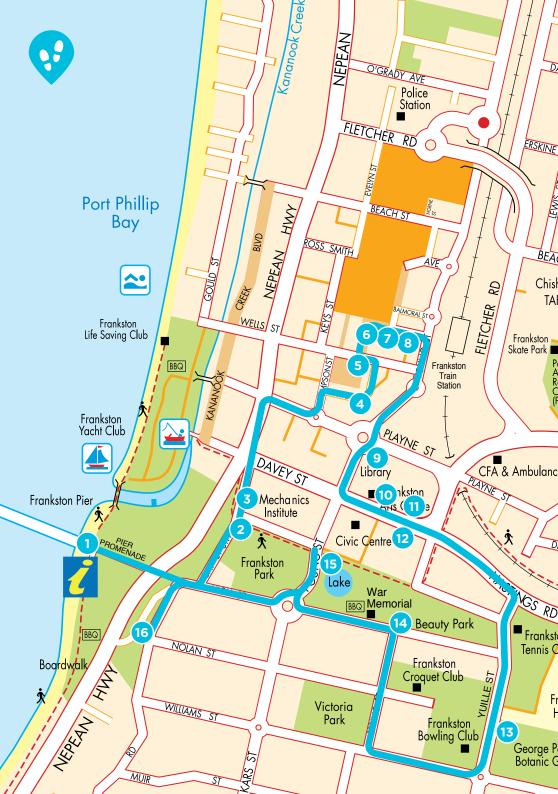
Beauty Park Corner Young and High Streets, Frankston Artist: Deborah Halpern



Corner of The Esplanade and Nolan Street, Frankston Artist: Bruce Armstrong

25 For more information, further listings and to access the online interactive maps, please go to discoverfrankston.com

16



COASTAL ARTS TRAIL

Recommended 1.5+ hours walk or 45 minute cycle



Yamala Mansion* 16 Yamala Drive. Frankston South



Olivers Hill Lookout 600N Nepean Highway, Frankston South



Round House* 581 Nepean Highway, Frankston Designed by Sir Roy Grounds in 1953



Frankston **Boardwalk** Pier Promenade. Frankston



Frankston Regional Foreshore Playground Frankston Waterfront. Pier Promenade, Frankston

Frankston Visitor

Information

7N Pier Promenade.

Centre[^]







Frankston Oasis

Pier Promenade, Frankston Artist: Anna Minardo

Sight Line Frankston Pier Pier Promenade, Frankston Artist: Louise Lavarack



9

10

11

13

15



Pier Promenade, Frankston Artists: Gillie and Marc

Lost and Found Pier Promenade, Frankston Artist: Anne Ross



Frankston

Landmark Bridge Pier Promenade,



1.1.1







27 For more information, further listings and to access the online interactive maps, please go to discoverfrankston.com



CULTURAL DRIVE

Recommended 3+ hours drive



Olivers Hill Lookout 600N Nepean Highway, Frankston South





Frankston



Grimwade Clock Tower Central median strip

Intersection of Playne Street and Nepean Highway, Frankston

Wells Street Plaza Precinct Wells Street Frankston



Frankston Train Station (Railway) 69A Young Street, Frankston

















Mulberry Hill 385 Golf Links Road, Langwarrin South

29 For more information, further listings and to access the online interactive maps, please go to discoverfrankston.com





Cranbourne Road, Frankston Artists: John Mead with Emily Karanikolopoulos (Note: No parking facilities. The sculpture changes every

Seaford Wetlands

McClelland Sculpture Park + Gallery[^]

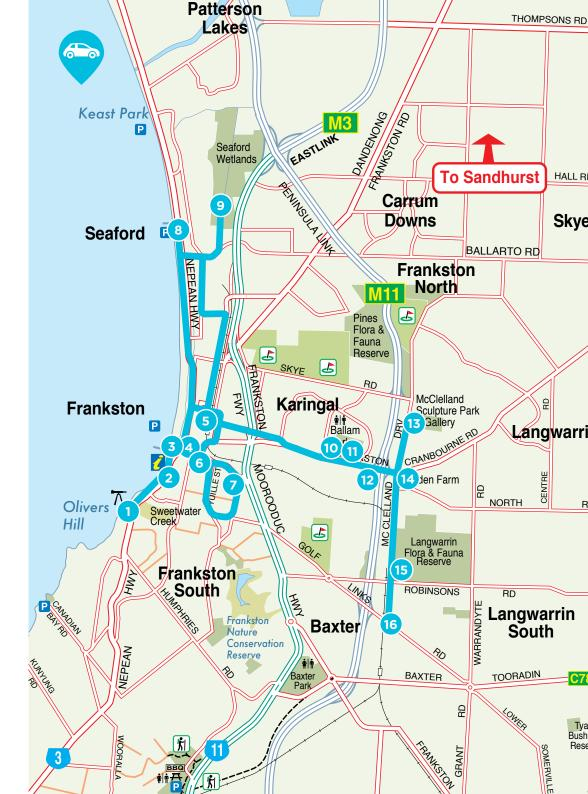
390 McClelland Drive. angwarrin



60 Frankston-Cranbourne Road, Langwarrin

Langwarrin Flora and Fauna McClelland Drive. Langwarrin

National Trust[^]



FRANKSTON Enjoy EVERY MOMEN

FRANKSTON VISITOR INFORMATION CENTRE

Expert advice and local recommendations

Maps and brochures

Locally and Australian made produce and giftware

Go to discoverfrankston.com 24/7 to plan your discovery.



FRANKSTON VISITOR INFORMATION CENTRE

7N Pier Promenade, Frankston Open 10am-4pm (Wednesday-Sunday) (excluding ANZAC Day, Good Friday and Christmas Day) Phone 1300 322 842 Email tourism@frankston.vic.gov.au

DISCOVERFRANKSTON.COM



